SP Crater near Flagstaff, AZ

Click on red boxes to zoom in

to **START**

How to use:

Click on these to see different views from the perspective of the red dot.

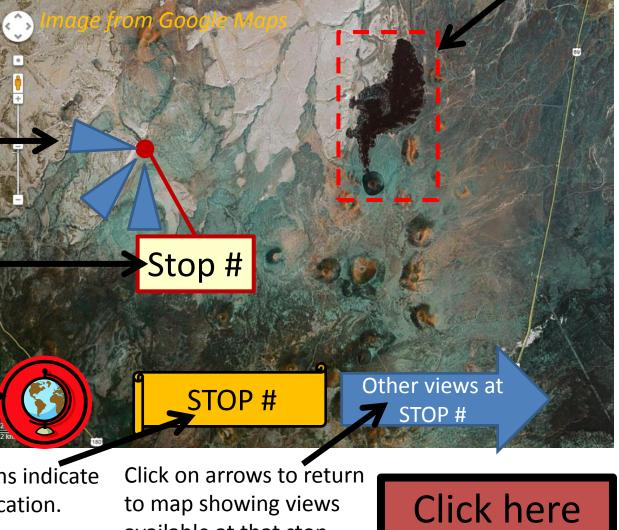
Click on these to go to a map showing the views available at that stop.

> Click on globe to return to map showing different stops.

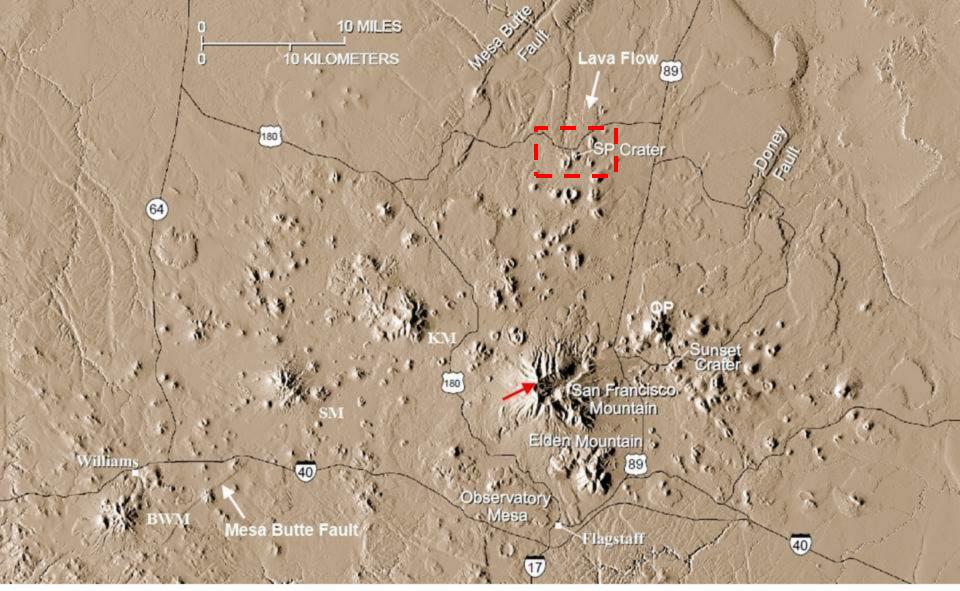
Yellow signs indicate current location.

available at that stop.


This virtual field experience was created from a field site visited during the 2010 NAGT SW Region annual field conference. Photos ©2010 Laura Lukes










Digital elevation map from geopubs.wr.usgs.gov/fact-sheet/fs017-01/fs017-01.pdf modiified by http://written-in-stone-seen-through-my-lens.blogspot.com/2012/09/hiking-mount-humphreys-of-san-francisco.html











































e Bar

Other views at STOP #2







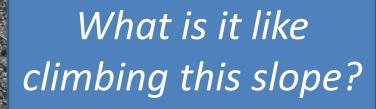








Other views at STOP #3




Like stepping into a bucket of loose gravel with each step (about 1-2 . hours to the top).















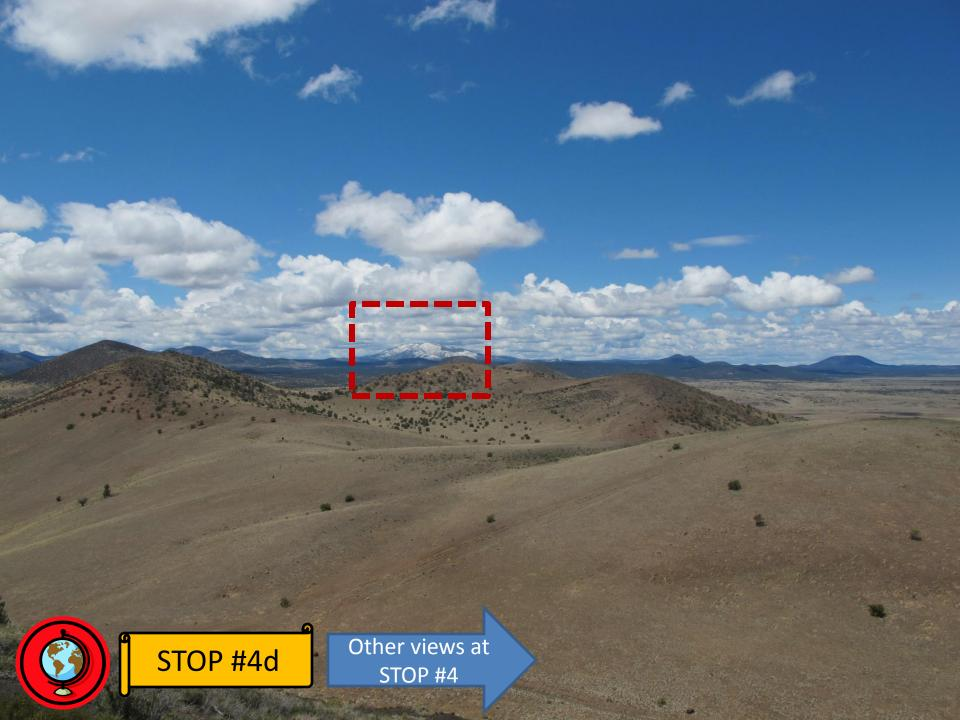








































Other views at STOP #6